

## SANFORD DOWNTOWN RAISE GRANT IMPROVEMENT PROJECTS

Ernie Martin MaineDOT Senior Project Manager

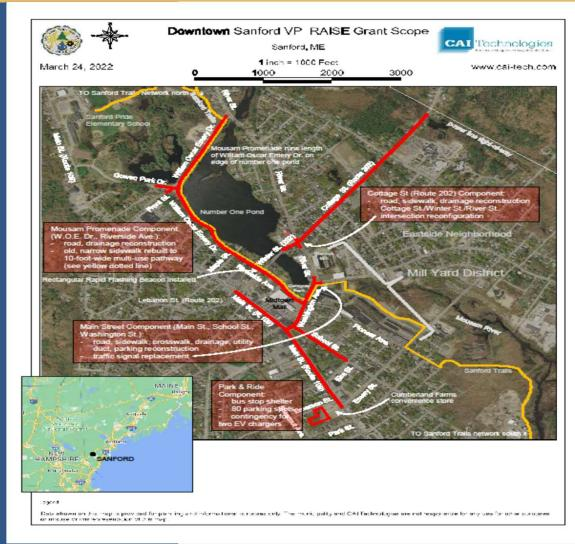
Ethan Flynn, P.E. VHB Project Engineer





#### PROJECT COMPONENTS

- Main Street(Downtown)
- Cottage Street(Route 202)
- Mousam Promenade (William Oscar Emery Drive, Riverside Ave.)
- Park and Ride







## MEETING AGENDA





#### Sanford Downtown, Raise Grant Improvement Project

Preliminary Public Meeting Thursday, November 17th, 2022 6:00pm-8:30 pm City Council Chambers, 919 Main Street, Sanford, ME 04037

#### Agenda

- 1) Welcome, Steve Buck, Sanford City Manager
- 2) Introductions and Project Descriptions, Emie Martin, MaineDOT Project Manager
- 3) Project Improvements, Design Overviews
  - Sanford Downtown- VHB
  - Cottage Street-VHB
  - William Oscar Emery Drive Trail- Gorrill Palmer
  - Park & Ride Facility- Gorrill Palmer
- 4) Project Timeline & Communications, Ernie Martin, MaineDOT
  - Project Schedule
  - Outstanding items
- 5) Questions/answers/thoughts:
  - Ground rules- in council chambers please raise your hand, when called upon, please stand up
    and state your name and who you are representing. If you're attending on Zoom raise your
    hand in the chat and we will call upon you. One person at a time.

Ernie Martin, MaineDOT, Senior Project Manager. Phone: 624-3381, Email: ernest martin@maine.gov





#### INTRODUCTIONS OF PROJECT DESIGN TEAMS & AGENDA

#### City of Sanford

➤ Matt Hill, City Engineer

Matt Provencher, Assistant City Engineer

#### **VHB**

➤ Tony Grande

**≻**Ethan Flynn

#### **Gorrill-Palmer**

➤ Don Ettinger

>Jared Winchenbach





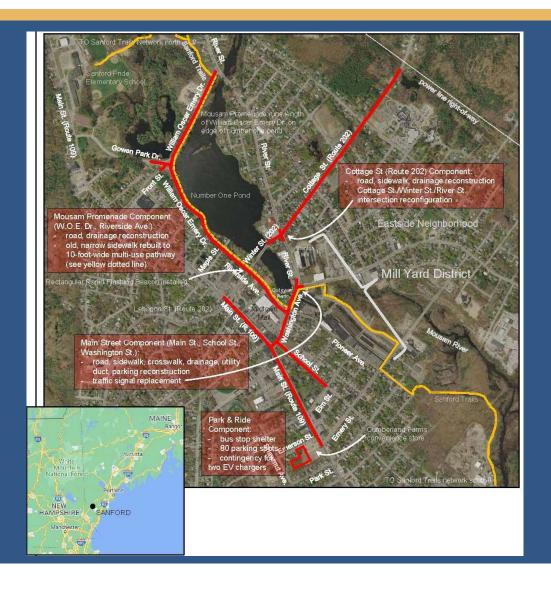
## DESIGN OVERVIEW

## SANFORD DOWNTOWN IMPROVEMENTS





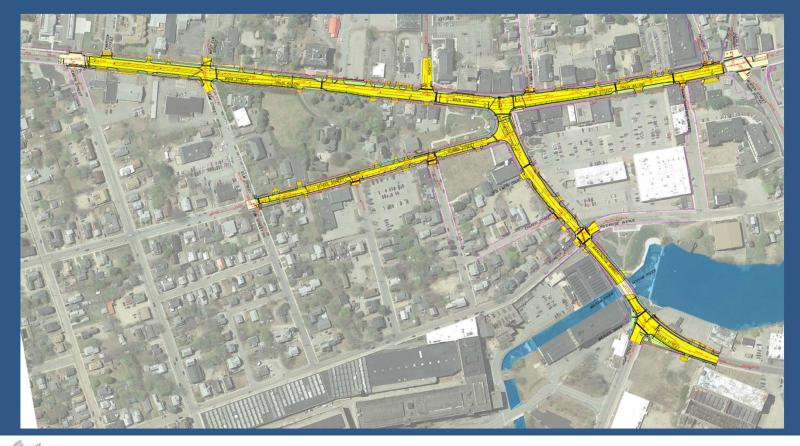
#### LOCATION MAP







#### DOWNTOWN IMPROVEMENTS OVERVIEW

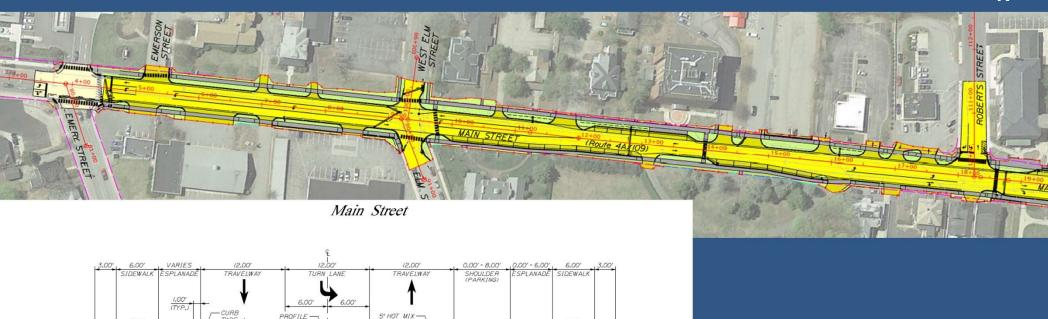


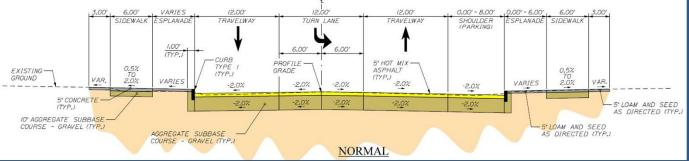




#### HIGHWAY OVERVIEW: EMERY ST - ROBERTS ST









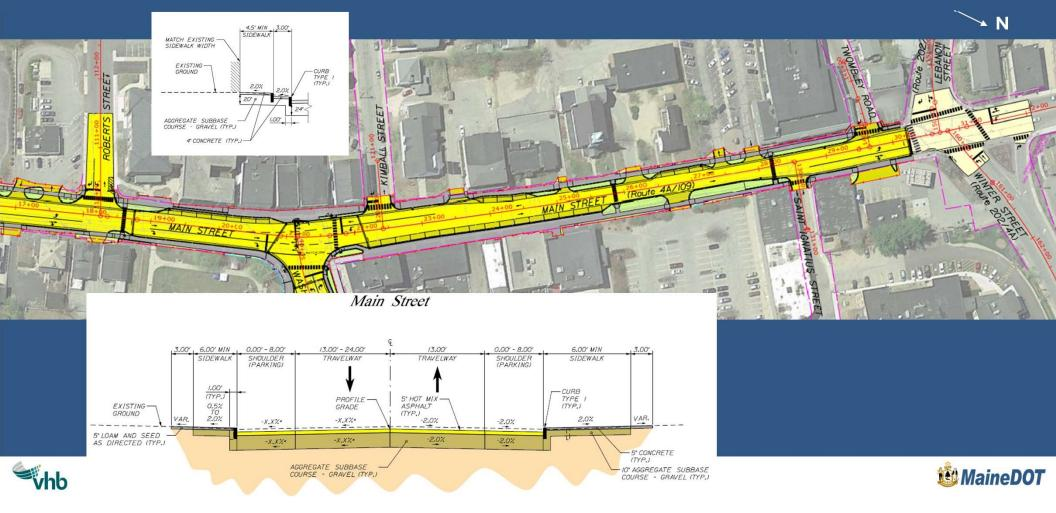








#### HIGHWAY OVERVIEW: ROBERT ST – ROUTE 202

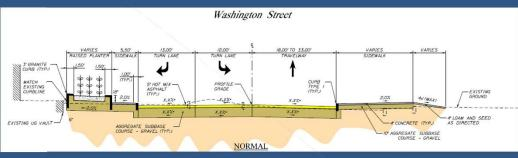


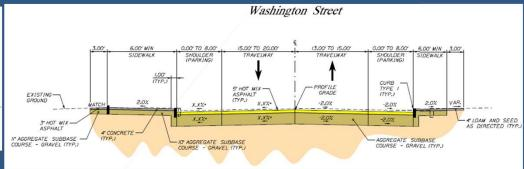




#### HIGHWAY OVERVIEW: WASHINGTON ST & RIVER ST



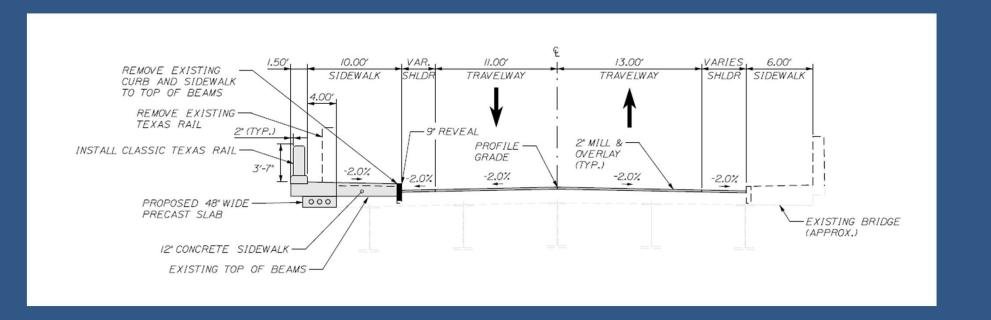








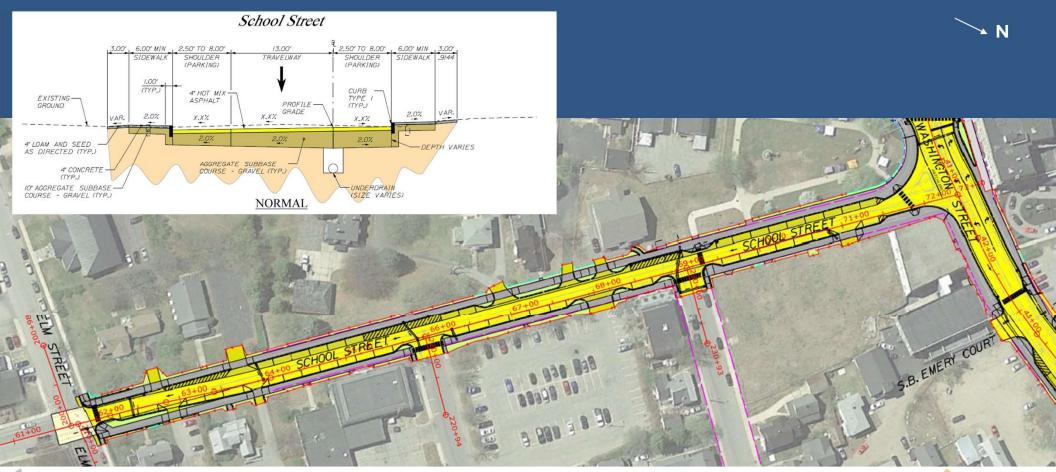
#### BRIDGE OVERVIEW: MOUSAM RIVER BRIDGES







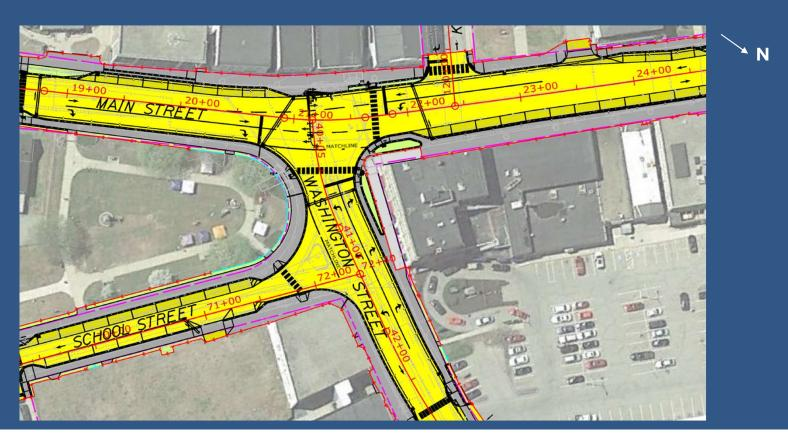
#### HIGHWAY OVERVIEW: SCHOOL ST







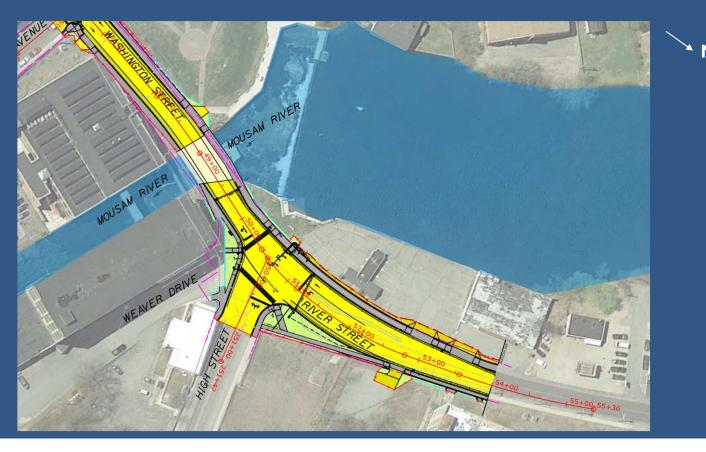
#### INTERSECTION OVERVIEW: MAIN/WASHINGTON/SCHOOL







### INTERSECTION OVERVIEW: WASHINGTON/RIVER/HIGH







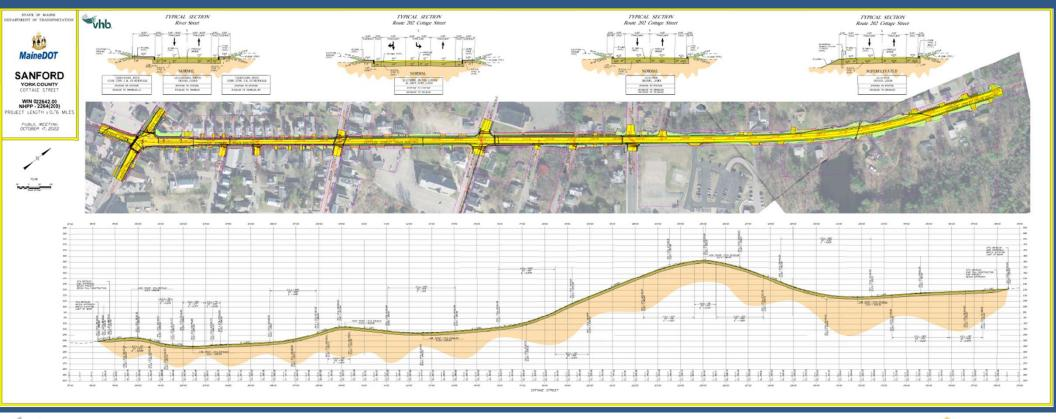


# DESIGN OVERVIEW COTTAGE STREET





#### COTTAGE STREET RECONSTRUCTION OVERVIEW

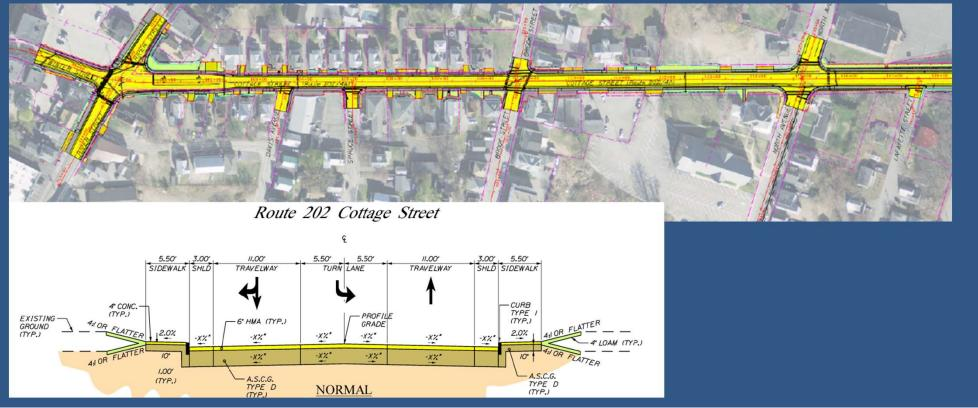






#### HIGHWAY OVERVIEW: RIVER ST - NORTH AVE

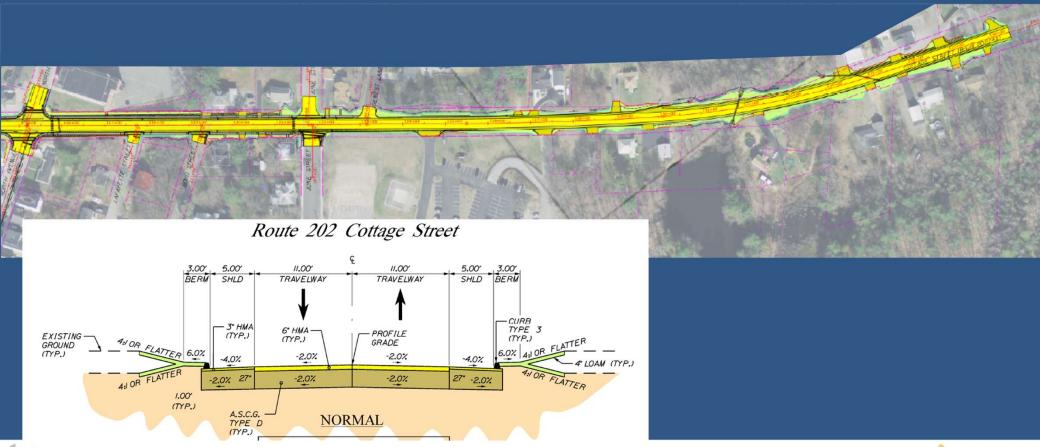








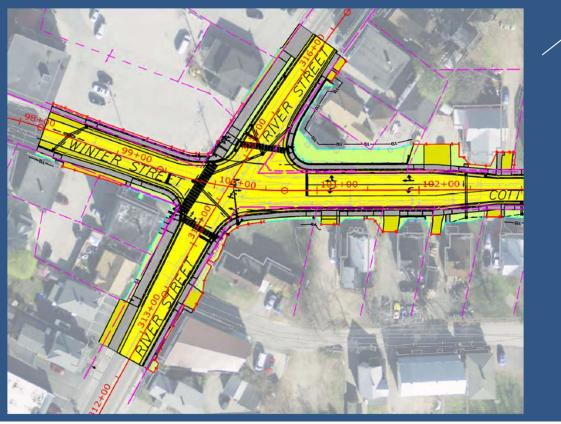
### HIGHWAY OVERVIEW: NORTH AVE - PROJECT LIMITS







### INTERSECTION OVERVIEW: WINTER/RIVER/COTTAGE

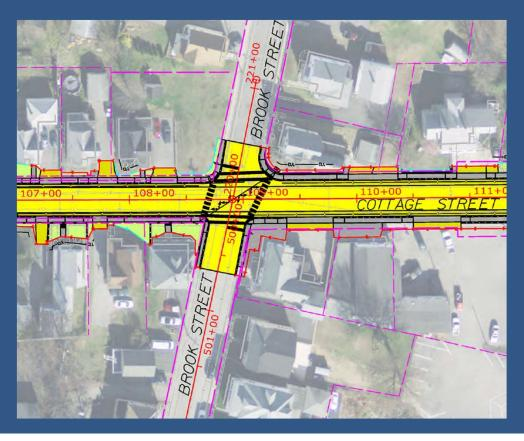








#### INTERSECTION OVERVIEW: BROOK/COTTAGE

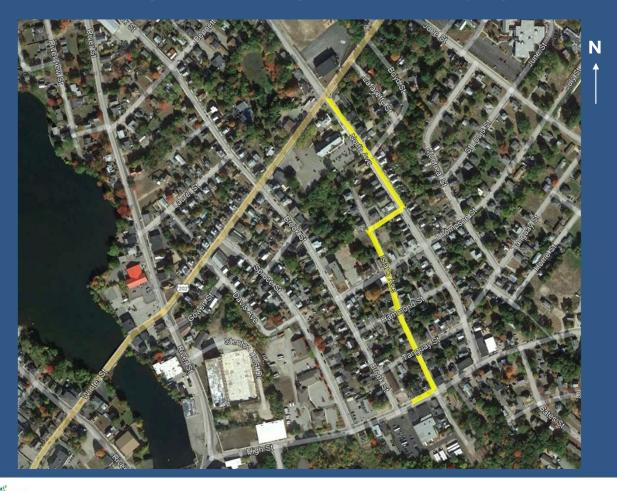








#### DRAINAGE IMPROVEMENTS OVERVIEW:







# DESIGN OVERVIEW GORRILL-PALMER





#### PROJECT TIMELINE & COMMUNICATIONS

- Open House/Preliminary Public Hearing Tonight 11/17/22
- Plan impact Complete- December 2023
- Final Public Meeting November 2023
- Right of way process begins
  - Final Mapping
  - Appraisals
  - Negotiations
- Project Plans, Specs & Estimate- November 2025'
- Project advertise- December 25'/January 2026'
- Bid Openings- January 2026'
- Project award- February 2026
- Construction Begin- March/April 2026
- Construction Complete- Fall 2028/Spring 2029





## PROJECT CONSTRUCTION FUNDING

Federal RAISE Grant Funding Source \$25,000,000

State Funding \$3,005,888.00

City of Sanford \$3,005,888.00

Federal Flexible Funding \$647,104.00





#### **QUESTIONS/ANSWERS/THOUGHTS**

Ground rules- in council chambers please raise your hand, when called upon, please stand up and state your name and who you are representing. If you're attending on Zoom raise your hand in the chat and we will call upon you. One person at a time.



